THE STATE OF UNDERSTANDING ON GROUNDWATER RECHARGE FOR THE SUSTAINABLE MANAGEMENT OF TRANSBOUNDARY AQUIFER IN THE LAKE CHAD BASIN

B. Ngounou Ngatcha¹, J. Mudry², C. Leduc³

¹Faculty of Science, University of Ngaoundéré, PO Box 454 Ngaoundéré, Cameroon
²UMR Chrono-Environnement, University of Besançon, F-25030 Besançon, France
³IRD, UMR G-EAU, University of Montpellier II, CC MSE, Montpellier, France

E-mail: ngatchangou@yahoo.fr

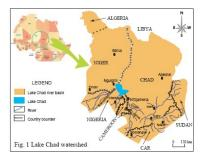
Abstract: Water resource management in the arid to semi-arid areas requires not only exploration and assessment of the available reserves, but also determination of groundwater recharge in order to evaluate the sustainable yield of the ressource. This paper highlights some key groundwater recharge studies on the Chad basin Quaternary aquifer using diverse methodologies : piezometric map, water balance, water table fluctuation method, water chemistry, environmental isotopic measurements in samples from groundwater and surface water and chloride mass balance technique. The results show that important recharge zones are located in topographically higher areas (Mandara Mountains, Guera and Batha massifs), and where there is exposed sand dunes. Indirect recharge to groundwater body is by seepage through the beds of Lake Chad, Rivers Logone-Chari, local ponds and non permanent rivers (Komadugu Yobe, Yedseram, Mayos).

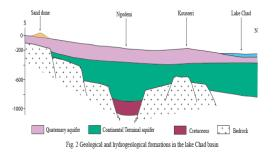
Keywords: Lake Chad basin, groundwater recharge, water resource management, arid-semiarid, climate variability, human activities.

Introduction

In the Lake Chad basin (fig. 1) the use of groundwater as supply has increased dramatically. In order to assure the water supply to the growing population under human activities, changes in climate variability, growing demands and catchment degradation, groundwater recharge investigation is one of the main concerns for water managers in the coming decades. It is believed that such information can be of great use to all those concerned with the issues of water resources management in the arid and semi-arid areas. This study is part of a larger effort to improve the knowledge and understanding of groundwater resources and their proper management in the Lake Chad basin.

The Lake Chad basin is a sedimentary basin formed in the Mesozoic era. According to the geological classification two aquifers may be distinguished, the Quaternary and the Continental Terminal aquifers (fig. 2). The Quaternary aquifer consists of sandy, deltaic and lacustrine deposits. This aquifer is unconfined and locally known as the shallow aquifer. Its in direct hydraulic contact with the Logone-Chari river. The Continental Terminal (CT) aquifer including the Pliocen and Oligo-Miocen (Kilian, 1931; Ngounou Ngatcha *et al.*, 2006) and, consists of sandstone and argillaceous sands. Key caracteristic of the CT are that it has generally been considered to be a classic example of an artesian aquifer system.





Methods for groundwater recharge investigation in the Lake Chad basin

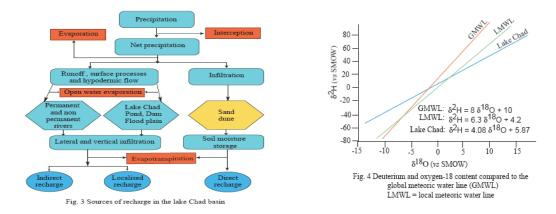
Over the last 40 years, much attention has been given to improving groundwater recharge investigation in the Lake Chad basin (UNESCO, 1969; Fontes *et al.*, 1970; Ketchemen, 1992; Njitchoua & Ngounou Ngatcha, 1997; Edmunds *et al.*, 1998; Goes, 1999; Djoret & Travi, 2001; Leduc *et al.*, 2000; Ngounou Ngatcha *et al.*, 2001; Gaultier, 2004; Goni, 2006; Ngounou Ngatcha *et al.*, 2007a; Ngounou Ngatcha *et al.*, 2007b). The main methods of investigation are shown in table 1. The more classical methods of groundwater investigation like hydrogeology and hydrogeochemistry are complemented with the methods of isotope hydrology and mathematical modelling.

Table 1: Methods for groundwater recharge investigation in the Lake Chad basin (blue is method tested and red the method not yet tested)

Methods	Water zone				Area of application in
	Rainfall	Surface	Unsaturated	Saturated	the Lake Chad basin
		water	zone	zone	
Thornthwaite method					Cameroon
Hydrogram of separation					Komadugu Yobe
Water balance					Hydrological basin
Water table fluctuation					Cameroon, Chad,
					Niger, Nigeria
Lysimeter and Soil Physics					Cameroon
Mathematical modelling					Quaternary aquifer
Stable isotopes (¹⁸ O, ² H)					Cameroon, Chad,
					Niger, Nigeria
Tritium					Cameroon, Chad,
					Niger, Nigeria
Carbon-14					Cameroon, Chad,
					Niger
Chlore mass balance					Nigeria
Chlore chemistry					Nigeria

Sources of recharge in the Lake Chad basin

There are three sources of recharge in the Lake Tchad basin (fig. 3). UNESCO (1969) carried out the first systematic study of groundwater recharge, using hydrograph records and groundwater dating methods with the isotopes (${}^{18}O, {}^{2}H, {}^{3}H$ and ${}^{14}C$) in parts of the Chad basin. Fluctuations of groundwater levels are direct reflections of the conditions that affect the aquifer, such as geology and climate. Near the River, water table fluctuations correspond closely with the dynamic water level of the river. Stable isotope in rainwater for the region has an average value of -4 ‰ $\delta^{18}O$ and -20 ‰ $\delta^{2}H$. Surface water samples from rivers and Lake Chad fall on the evaporation line of this average value (fig. 4).



 δ^{18} O and δ^{2} H values of groundwater were close to each other. There was evidence of enrichment of heavy isotopes in groundwater due to evaporation. Plotting δ^{18} O and δ^{2} H, one obtains a linear relationship that follows the equation δ^{2} H = 6,3 δ^{18} O + 4,2 typical for water that was subject to kinetic evaporation and therefore exhibits a slope significantly different from that of the global meteoric water line (GMWL: δ^{2} H = 8 δ^{18} O + 10). Measured tritium activities indicate that a large variation exists in groundwater age throughout the Quaternary aquifer. Tritium results in groundwater samples gave evidence for ongoing recharge. The shallow aquifers contain more than 50% carbon-14 and the deep aquifers less than about 4% carbon-14. Recharge rates range from 14 - 49 mm/yr, on the basis of unsaturated zone Cl values and rainfall chemistry. Nitrate is generally the contaminant of most concern in the Chad basin.

Conclusions

A critical component to managing water resources is understanding the source of the groundwater that is extracted from a well. In spite of the lack of knowledge on basic hydrogeological parameters of the aquifers involved and piezometric data, environmental isotopes enabled the identification of different types of recharge. The mechanism of the recharge for wells along the Lake Chad is not uniform. To improve the supply guarantee for a given water demand, much more needs to be known about the interactions between groundwater and the surface water (Lake Chad, local ponds), from the hydrodynamic and hydrogeochemical point of view. Some research are planned to overcome these uncertainties.

References

Djoret D,Travi Y (2001) Groundwater vulnerability and recharge or paleorecharge in the southeastern Chad basin, Chari Baguirmi aquifer. In: Isotope techniques in water resource investigations in arid and semi-arid regions, *IAEA-TECDOC-1207*, pp 33–40.

EdmundsWM, Fellman E, Baba Goni I, McNeill G, Harkness DD (1998) Groundwater, paleoclimate and paleorecharge in the SW Chad basin, Borno State, Nigeria. In: Isotope techniques in the study of past and current environmental changes in the hydrosphere and the atmosphere. IAEA, Vienna, pp 693–707.

Fontes J-Ch, Gonfiantini R, Roche MA (1970) Deutérium et oxygène-18 dans les eaux du lac Tchad, Isotope Hydrology, Proc Symp Vienna, 1970, 387p.

Gaultier G (2004) Recharge et paléorecharge d'une nappe libre en milieu sahélien (Niger Oriental: approches géochimique et hydrodynamique. Thèse Doctorat. Université Paris Sud, Orsay, 179p.

Goes BJM (1999) Estimate of shallow groundwater recharge in the Hadeija-Nguru Wetlands. Semi-arid northeastern Nigeria. *Hydrogeology Journal* 7: 305–316.

Goni IB (2006) Tracing stable isotope values from meteoric water to groundwater in the southwestern part of the Chad basin. *Hydrogeology Journal* 14(5): 742-752.

Ketchemen B (1992) Etude hydrogéologique du Grand Yaéré (Extrême Nord du Cameroun). Synthèse hydrogéologique et étude de la recharge par les isotopes de l'environnement. Thèse de Doctorat 3*ème* cycle, Université Cheikh Anta Diop Dakar, Sénégal.

Kilian C (1931) Des principaux complexes continentaux du Sahara. *C R. S. Soc. Géol. France*, 9 : 109–111. Leduc C, Sabljak S, Taupin JD, Marlin C, Favreau G (2000) Estimation de la recharge de la nappe quaternaire dans le Nord-Ouest du bassin du Lac Tchad (Niger oriental) à partir de mesures isotopiques, *C. R. A. S. Paris*, 330: 355–361.

Ngounou Ngatcha B, Mudry J, Wakponou A, Ekodeck GE, Njitchoua R, Sarrot-Reynauld J (2001) Le cordon sableux Limani-Yagoua (Nord Cameroun) et son rôle hydraulique, *J Afric Earth Sci*, Vol. 32(4) : 889-898.

Ngounou Ngatcha B, Mudry J, Leduc C (2006) A propos des aquifères du Continental terminal dans le bassin du lac Tchad. 21st Colloquium on African Geology, Geoscience for Poverty Relief, Maputo, Mozambique, 3–5 juillet 2006, *Abstract book*, p 374.

Ngounou Ngatcha B, Mudry J, Aranyossy JF, Naah E, Sarrot-Reynauld J (2007a) Apport de la géologie, de l'hydrogéologie et des isotopes de l'environnement à la connaissance des «nappes en creux» du Grand Yaéré (Nord Cameroun). *Journal of Water Science/Revue des Sciences de l'eau*, vol. 20(1) : 29-43.

Ngounou Ngatcha B, Mudry J, Sarrot-Reynauld J (2007b) Groundwater recharge from rainfall in the southern border of Lake Chad in Cameroon. *World Applied Sciences Journal*, 2 (2): 125 - 131.

Njitchoua R, Ngounou Ngatcha B (1997) Hydrogeochemistry and environmental isotopic investigations of the North Diamaré plain, Extreme-North of Cameroon, *J Afric Earth Sci*, Vol. 25 (2): 307–316.

UNESCO (1969) Synthèse hydrologique du bassin du lac Tchad. Projet UNESCO/Fonds spécial, 1966-1969, Rapport technique présentant les principaux résultats des opérations, 217p.